
Maple Shade, N.J. Brickyards Deed Histories



Kilns are domed shaped


Truck tilts to pick up bricks

Photos are Graham Brickyard.

A portion of the "Clay Pits" remain undeveloped today, as marsh land, east of N. Pine Ave. and south of the railroad tracks.

On the following pages are deed histories of the brickyard lands. Most town's people, even if they are too young of age to remember the Graham Brickyard which operated until 1956 when the clay supply was exhausted, know of the "Clay Pits" along the rail road tracks east of North Pine Ave.

The brick home on the north side of Main Street as you come up "Brickyard Hill," as some have called it in a past generation, into Maple Shade Township from Moorestown is another historical reminder. This was a once a double house where John Muffett and his son Robert Muffett lived. This yard was sold to Augustus Reeve and known as the Maple Shade Brickworks. Another product beside bricks was terra cotta sewer pipes and other terra cotta products.



The John and Robert Muffett Brick and Tile Yard house in 2006. Now 919 East Main Street, Maple Shade, NJ, converted into a single house. The Muffett's house was built about 1863.

The Depression ended the front brickyard land but the back brickyard, under Graham Brick Company, operated until 1956.

We will first list the back, and then list the front brickyard chain of titles.

Over the period of time the brickyards of Maple Shade were used, technology changed from primitive methods of digging the clay, stirring the clay, water and sand mixture by horses walking in a circle turning a pug mill and hand packing the clay into wooden molds to later using an excavator to dig the clay and machinery to mix the clay and cut the clay into bricks.

The brickyard land north of the railroad is today an industrial complex. Some of the brickyards' land was taken away for the making of S-41, now Route 73. I saw an old tax map that showed an old branch of the Pennsauken Creek that had been filled in or changed to straighten it. A portion of the "Clay Pits" remain undeveloped today, as upland marsh land, east of N. Pine Ave. and the railroad tracks.

During the digging of deep clay pits various small fossils were uncovered and the Philadelphia Natural Academy of Science made field trips to the site.

Area Brickyards Background-

The "Merchantville Clay Strata" runs along western NJ in Burlington and Camden County. It is a result of New Jersey once being under water. You will have to ask someone like Hank Baron, a member of the Maple Shade Historical Society, for more information. In the clay, due to low oxygen exposure, etc..., fossils such as fossilized shells and sharks' teeth have been preserved.

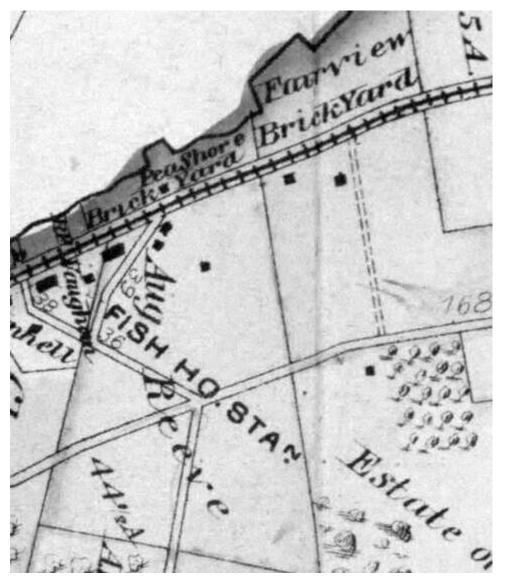
In times past there have been small brickyards all about the area. There have also been bricks made for Quaker Meeting houses and old farmhouses obtained from clay dug up on someone's farm. There were three areas though where a lot of bricks came from for many years-

Pea Shore/ Fish House Station, Pennsauken, NJ Fieldsboro/ Bordentown, NJ Maple Shade, NJ

Pea Shore/ Fish House Station, Pennsauken, NJ-

From a book about Camden County written by Jeffery M. Dorwart, 2001-

In the northeastern part of Stockton Township, Augustus Reeve acquired five kilns at the Pea Shore Brick and Terra Cotta Works, operating since the 1840s on the river above the mouth of Cooper's Creek, and began shipping products to the city from the Fish House station of the Pennsylvania Railroad, Amboy Division. Hugh and Joseph Hatch took over the Fairview Brick Works, already operating under a lease agreement on their land along the riverfront three miles above Camden. Soon, the Hatch brick factory turned out millions of paving and building bricks to develop metropolitan Camden County neighborhoods. The Hatch industries hired African, Irish, and German American laborers, many of whom resided around the tiny village of Pennsauken, first settled in 1878 east of Merchantville.



Detail from the G.M. Hopkins Philadelphia and the Environs 1877 Atlas




Fig. 1. General view of Hatch & Son's clay pit, at Fish House.

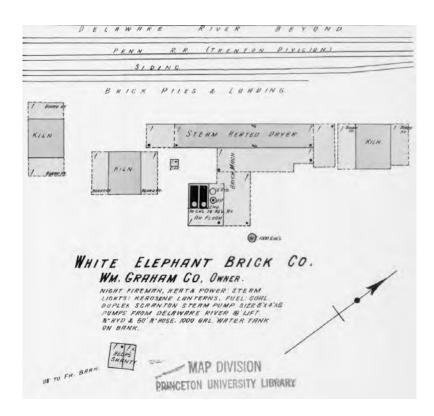
Photo from the State Geologist, Vol. 6, 1904

From the Congressional Serial Set, issue 7147, 1916-

(u) Augustus Reeve. - This property is located at Fish House, N. J., just above the Atlas Cereal Co. Frontage, 780 feet. It was formerly the site of a brickyard. Nothing remains of this plant but a chimney, as the clay deposits gave out 15 years ago, and it has since been idle. The owner states that he has been unable to sell the property because of the shoaling of this part of the river.

(v) The *Hatch Brick Works*, above Fish House, has a frontage of 936 feet on the old exterior wharf line. This plant is now running and bricks are shipped by water only to Camden, Philadelphia, and other Delaware River points. The depth at the wharf is about 6...

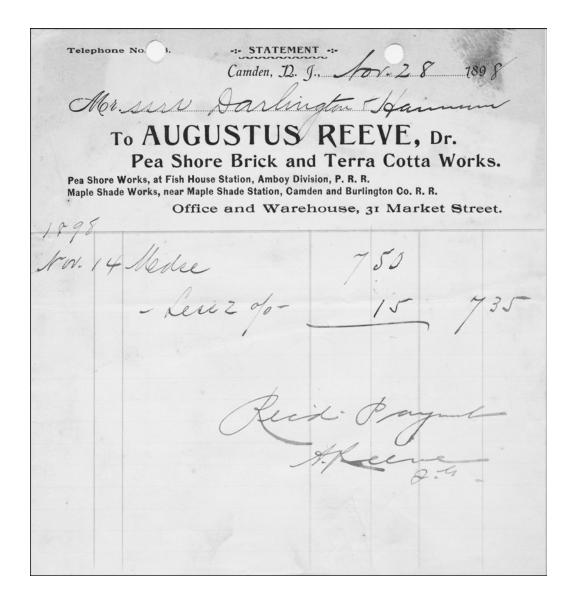
Fieldsboro/ Bordentown, NJ-



1915 Sanborn map detail of William Graham's brickyard in Fieldsboro. Map- Bordentown, Burlington County, NJ: including Fieldsboro (Sheet 13)



Church Brick Company ad from a Moorestown newspaper The Church Brick Company, for a short time, had a branch in Maple Shade. Maple Shade, NJ-





Ad from the Moorestown Chronicle Directory, 1907

Geo. Sauselein brick and tile cement

Piné Avenue

Maple Shade

Ad from the Maple Shade Progress, 1917

The back brickyard, north of the railroad, was operated by the Sauselein family, then the William Graham Brick Co.

The front brickyard, south of the railroad, was run by Thomas Lippincott (also the back brickyard as there was no boundaries), John Muffett and Son, Augustus Reeve, John S.E. Pardee, and the Church Brick Co.

The rest of this report will focus on the brickyards that were at Maple Shade, NJ

The Number of People Employed by the Brickyards in Maple Shade-

(Note- John Pardee Yard unlisted for these particular years)

Pre-Depression Years-

1901 Industrial Directory of New Jersey-Brick, Augustus Reeve- employed 25 men Brick, Theo. Sauselein- 10 men

1907 Industrial Directory of New Jersey-Brick, Augustus Reeve- 25 m Brick, Theo. Sauselein- 10 m

1915 Industrial Directory of New Jersey-Reeve, common and fire brick- 45 persons Sauselein, common brick- 12 persons

1918 Industrial Directory of New Jersey-Reeve, common and fire brick- 45 persons Sauselein, common brick- 5 persons

1927 Industrial Directory of New Jersey-Church Brick Co., Plant No. 3, bricks, employs 30 males

Post Depression Start-

1934 Industrial Directory of New Jersey-Graham, William, Brick Mfg. Co., common and face brick, 25 persons, (the detail lists 35 persons not 25 and William Graham is Pres., L.J. Appleton is sec-treas.)

1940-41 Industrial Directory of New Jersey-Graham, William, Brick Mfg. Co., common and face brick, 40 persons,

1943-44 Industrial Directory of New Jersey-Graham, William, Brick Mfg. Co., common and face brick, 40 persons,

1946-47 Industrial Directory of New Jersey-Graham, William, Brick Mfg. Co., face brick (colonial and textured), and common bricks, 35 persons

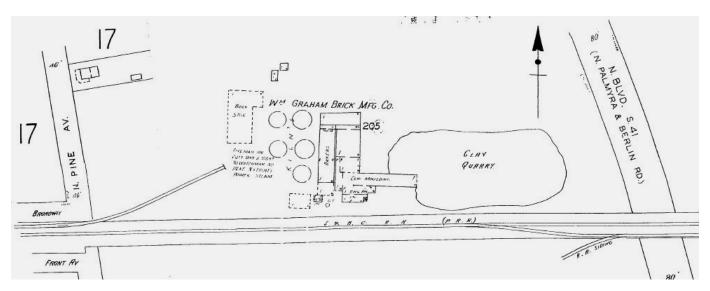
1949-50 Industrial Directory of New Jersey-Graham, William, Brick Mfg. Co., face brick (colonial and textured), and common bricks, 35 persons

1956-57 Industrial Directory of New Jersey-Brick, Wm. Graham, Pine Ave. & R.R., brick and hollow tile, m-28

Beginning of Chain of Title-

(Records are not moving forward but backward in time)

The Back Brickyard, Lasted Until 1956-



The William Graham Brickyard was north of the railroad. In this 1944 Sanborn map it has round drying kilns made of brick.

Obituary from the Maple Shade Progress newspaper, April 11, 1935-

Local Brick Mfg. Dies In Hospital

Wm. Graham Passes Away Victim Of Appendicitis; Buried Wednesday

William Graham, 59, of 30 West Maple Avenue, Moorestown, president of the William Graham Brick Manufacturing Company, of Maple Shade, died Sunday at West Jersey Hospital, Camden, a victim of appendicitis.

Mr. Graham was the third generation to carry on the business of brick manufacturing. Until 1927 he was president of a brick manufacturing plant for 40 years in Fieldsboro. He then established the plant at Maple Shade. In that year he moved to Moorestown from Fieldsboro.

Surviving him are his son, Carl; two daughters, Mrs. L.J. Appleton and Mrs. Harry Robinson, all of Moorestown, and three brothers, Clarence, of Maple Shade; Frank and Bert, both of Fieldsboro.

Funeral services were held at 2 p.m. Wednesday at the home. Burial in Bordentown Cemetery.

Louis H. Gross, Marvin Kowit and Gabriel Berk, co- partners, parties. took title on November 5, 1956 under deed book 1295 page 223 sold by William Graham Brick Manufacturing Co., a New Jersey corporation, by Carl Z. Graham, L.J. Appleton, Helen Appleton, and Marion G. Robinson, Directors as Statutory trustees in Dissolution, parties.

Tract 1- 12.1821 acres Tract 2- 0.640 acres Tract 3- 1.356 acres

William Graham Brick Manufacturing Co.

took title on April 7, 1926

under deed book 670 page 27

sold by William Graham and Susanna Graham, his wife

to lands formerly of Benjamin Stiles (later Horace Roberts), and lands formerly of Theodore Sauselein (now George G. Sauselein, Sr.)., corner of land of Ellena Sauselein Hagmaier (wife of John F. Hagmaier), point corner to VanGermert's land, to North Branch Pennsauken Creek.

William Graham of Trenton, in the county of Mercer and State of New Jersey took title on September 30, 1925 under deed book 655 page 404 sold by George B. Evans, and Geraldine A. Evans, his wife, of Moorestown, in the county of Burlington and State of New Jersey (Note- George B. Evans was a lawyer who also dealt in Real Estate business)

George B. Evans took title on August 21, 1924 under deed book 632 page 273 sold by George G. Sauselein, Sr.

George G. Sauselein Sr. took title on September 4, 1915 under deed book 519 page 158 sold by Theodore Sauselein for one dollar "all that certain tract or parcel of land and premises, situate at Maple Shade, in the Township of Chester, in the county of Burlington and State of New Jersey, BEGINNING at a stone in the northerly line of the right of way of the Camden and Burlington County Railroad at a point in the dividing line between the lands of Benjamin Stiles, now Horace Roberts and lands of Theodore Sauselein and extends thence ((1)(2)(3) degrees, minutes, etc...), to upper branch of Pennsauken Creek thence (4) up the middle line of said creek the various courses and distances thereof to the intersection of said line of said creek, with line of land now or late of Augustus Reeve, thence (5) Southwesterly along the dividing line between lands of the said Augustus Reeve and the said Theodore Sauselein of the right of way of the Camden and Burlington County Railroad and thence (6) Westwardly along the northly line of said right of way of the said Camden and Burlington County Rail Road Co., the distance what it may be to the place of beginning, BEING what is known as Sauselein Brick Yard."

Sauselein Brickyard-

(Note- North Pine Ave. was previously named Sauselein Ave.)





Theodore Sauselein Sr. purchased land on both sides of the railroad east of Pine Ave. He built a home and a slaughter house near the railroad. He later established the Sauselein Brickyard, which was north of the railroad tracks. (Information from "Maple Shade A Story of 300 Years.")

His sons also built brick houses at 31 and 39 North Pine Ave. (Then Sauselein Lane). The photo to the top left is of one of the son's houses. Theodore Cash Sauselein finished his. George Sauselein never finished his front porch or steps so that the Tax Assessor could not assess it a completed house. (Thats what is written on the back of the photo.)

Thats either a joke or a short-lived truth because in the bottom photo are the two brother's houses with the front porches completed on both. These brick homes are no longer there. You can see Holly Ave. homes in the background. From the book "Maple Shade A Story of Three Hundred Years" written by the Cutler family and published by the Maple Shade Historical Society-

In 1897 Theodore Sr. established a second brickyard north of the railroad. Clay was dug by hand and loaded on carts, later on a line of carts hauled by a small engine on a narrow-gauge railway, and taken to the forming shed. From there the raw bricks were taken to the huge dome- shaped kilns, baked for several days at high temperatures, and in a week were ready to be stored in the supply yard.

The second yard in the early 1900's was operated by Middlemiss. Both yards were supplied with clay dug from deep pits. When the pits were no longer used, they filled with water making excellent swimming holes in summer and skating ponds in winter.

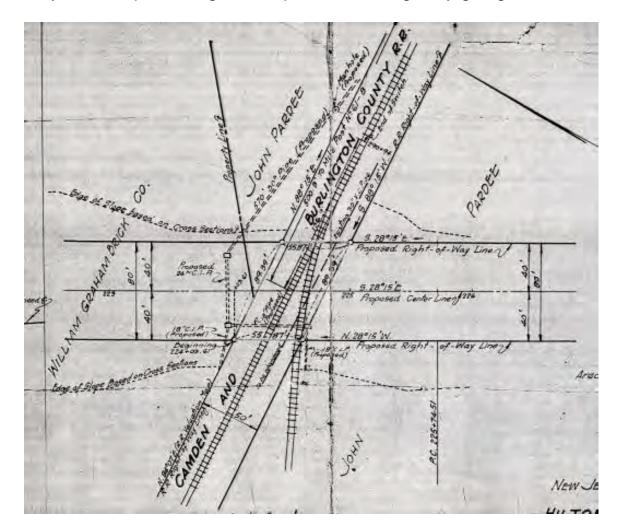
Theodore Sauselein took title on April 7, 1881 under deed book I 10 page 234 &c. sold by Richard D. Jones

Richard D. Jones took title on March 22, 1877 under deed book M 9 page 393 sold by Joseph Walton and Lydia L. Walton his wife for the sum of 4,500 dollars 47 acres and 60/100 of an acre Being part of a larger tract of land which the said Lydia L. Walton (then Lippincott) became seized by virtue of a deed partition from under seals of Thomas Lippincott and Dinah his wife and Joseph W. Lippincott and Ann his wife in 1858.

Jos. Walton 12 And 1

From an 1877 GM Hopkins map-

The above mentioned 47 acres would be the tract on the map owned by Joseph Walton.



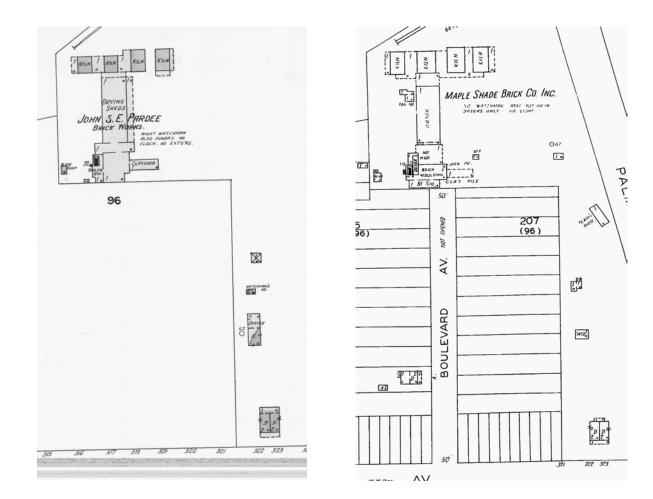
A County Plan Map showing the Proposed S-41 Highway going under the R.R.-

Besides the Depression, S-41, now Rt. 73, didn't help the brickyards!

The Front Brickyard, The Depression Ended It-

From the "Mineral Industry of NJ" for 1932, by Meredith E. Johnson, published in 1934-

The Maple Shade Brick Company, Maple Shade, has not operated for several years and probably will not be reopened.



Augustus Reeve/ John Pardee Brickyard in 1923

John Pardee's Maple Shade Brick Co. yard in 1929 with subdivision

The Depression ended the front brickyard which John Pardee was then leasing to the Church Brick Company and the Main Street area brickyard land was not to be used again for such. The below 1941 Final Degree doesn't mean that it stayed open until then. Operations were stopped earlier.

The Township of Chester took title on December 8, 1941 under deed book 939 page 291 In Chancery of New Jersey, Final Degree The Township of Chester in the County of Burlington Complainant, and Maple Shade Brick Company, John S.E. Pardee Brick Company, Lydia B. Griscom, The Pennsylvania Company for Insurances on Lives and Granting Annuities, The American Oil Insurance Company, John S.E. Pardee, Ethel E. Pardee, and Ernest Nichols, Defendants.

Two interesting deeds-

Rancocas Distilleries took title in 1934 under deed book 835 page 165 sold by John S.E. Pardee

The State of New Jersey took title on June 13, 1930 under deed book 768 page 49 sold by the Maple Shade Brick Co. John S.E. Pardee President, James S. Pardee Secretary Something to do with State Highway S-41 (Note that John Pardee owns the Maple Shade Brick Company. This was the name that the John S.E. Pardee Brick Co. used.)

Church Brick Company-

From The Clay-worker, Volumes 85-86, page 63, 1926-

The Church Brick Company, Fieldsboro, NJ, has acquired the former plant of the Pardee Brick Company at Maple Shade, NJ. The works will be remodeled and new machinery installed to develop an output of 40,000 bricks per day. The present plants at Fieldsboro will be continued.

They are still in business today, located in Bordentown, NJ. Below is a quote from their website (old version), churchbrick.com-

Thomas J. Church, LeRoy Church, Sr., and a few minor investors founded the Church Brick Company in 1916 and incorporated in the State of New Jersey in 1918. The first two brick plants were located in Fieldsboro, NJ and in the 1920's a third brick plant was purchased in Maple Shade, NJ. With the onset of the depression and having over three hundred employees on payroll, the company was forced to close one plant in Fieldsboro and the Maple Shade plant.

Church Brick Company's Short Time Leasing from John S.E. Pardee

(The title chain is written from beginning to end here-)

The Church Brick Company on Nov. 17, 1925 under deed book 659 page 275 from John S.E. Pardee agreed to Lease the land and buildings etc... for a ten-year lease agreement from Jan. 1, 1926 to December 31, 1936.

John S.E. Pardee known as Lesser and Church Brick Co. herein after called the Lessee.

Church Brick Company under deed book 721 page 355 November 15, 1928 from John S.E. Pardee "That a lease agreement dated on the 17th day of Nov. 1925.... has been surrendered and cancelled." (another date- expires 3-18-28)



LEROY CHURCH

prominent business and church man of Bordentown township, who has announced his candidacy for Freeholder on the Republican ticket. "Performances, Not Promises" will be his campaign slogan.

From the Maple Shade Progress, August 29, 1935

John S.E. Pardee (Maple Shade Brick Company)-

From the Brick and Clay Record, Vol. 61, page 46, July 11, 1922-

SELLS OUTPUT FOR 12 MONTHS

The John S. F. Pardee Co., Maple Shade. N.J., operating a local plant for the manufacture of brick, will develop capacity output at its plant, and expects to operate on this basis for an indefinite period. The installation of a special type brick-making machine, rated at 40,000 brick per hour, has recently been completed, and will be run on a nine-hour day working basis. The company has secured a contract from the Philadelphia (Pa.) Highway Bureau for all of its brick requirements for the next 12 months. John S. E. Pardee is head.

Pardee previously had a brick business in Philadelphia. From the Brick and Clay Record, Vol. 55, Issue 7, Sept. 1919-

The John S. E. Pardee Co., Heed Building, Philadelphia, Pa., is doing its usual good business in the sale of common, face and paving brick. The company is the sole representative of the Mack & Pennsylvania Clay Works, and handles material in carload lots for delivery on the job. In the matter of straight hard, stretcher and salmon brick, the shipments for different building operations are now averaging about 200,000 bricks daily. A fine grade of buff, gray and red face brick is sold, and in complete range of colors. This specialty is produced of vitrifying shale and fire clay. The company also handles a fine quality of vitrified paving brick.

An excerpt from Arthur Cutler's original Maple Shade story which was in the Burlington County Realtor magazine, Spring 1955 issue-

The Burlington County Maps published in 1876 show the brickyard belonging to Joseph Walton located in the easterly end of Maple Shade. There was clay near to hand. This was put into a large drum, where it was mixed by horses on a treadmill. In later years, after the clay from the north side had been exhausted, a narrow gage track was put in and horses pulled carts of clay across from the pit on the south side of Main Street. The tracks still remain, where they can be seen crossing Main Street today. John Pardee was the last owner and operator of the yard.

Note- Take that information with a grain of salt. There is at least one error.

John S.E. Pardee took title on February 15, 1921 under deed book 582 page 241 sold by William F. Reeve, Executor and Trustee under Last Will and Testament of Augustus Reeve, deceased, and Elizabeth Cooper Reeve and Laura Reeve, two of the daughters of Augustus Reeve deceased, all of the City and County of Camden and State of New Jersey, parties of the first part, and John S.E. Pardee of the Borough of Collingswood in the County of Camden and State of New Jersey, party of the second part. (Augustus Reeve died June 15, 1920)

First Tract- to Iron Bridge over Pennsauken Creek, corner Thomas Lippincott's land, Caleb Haines, Josiah H. Venable, containing 12 acres and 41/100 acres of land.

from Frank S. Marlor and Elener F. Marlor, his wife, March 10, 1890, under deed book 281 page 116 to Augustus Reeve.

Second Tract- meadow to George Brown's land along land late of Frank S. Marlor, Being the same premises which George Brown (widower) on March 18, 1890 under deed book 285 page 135 sold to Augustus Reeve.

Third Tract- from the Iron Bridge on the Camden Turnpike road to land of John R. Mason, Charles C. Haines, late William B. Haines, excepting thereout a lot of land containing one eighth of an acre of land known as the "Roberts Monument Lot" containing Twenty six acres and 81/100 of an acre, Being the same premises which John R. Mason and Margaret W. Mason his wife by deed dated March 17, 1900, deed book 344 page 337, conveyed unto Augustus Reeve.

Excepting out of the above tracts- First Tract- railroad to land of Theodore Sauselein, Second Tract- from Augustus Reeve to the Burlington County Railroad Co, on Jan. 12, 1912, book 476 page 250, Third Tract- Roberts Monument Lot.

(Take notice that the Maple Heights housing development begins with Boulevard Ave. BECAUSE the land to the east was once brickyard clay pits. The Maple Heights Land Co. took title on March 25, 1908, under deed book 430 page 266, sold by John R. Mason and Margaret his wife, who took title on March 25, 1867, under deed book P7 page 36, sold by Joseph W. Lippincott.)

There was also the C. Pardee Tile works in Perth Amboy NJ, established around 1890. The company manufactured front, fire, and paving brick, sewer pipe and a very limited amount of floor and glazed tiles.

The below photo and quoted information are from the book-The Clays and Clay Industry of New Jersey by Heinrich Ries and Henry B. Kummel, 1904-

PLATE XLI.




Fig. 1. Reeve's clay pit, Maple Shade. Clay Marl I and II.

(Note the horse or mule pulling the clay cart on small gauge railroad tracks.)

Maple Shade- The same Clay Marl formation is worked by T. Sauselein, at Maple Shade (Loc. 150), on the north side of the railroad tracks. Here the beds are mostly weathered, but burn to a hard, red brick, and make a good product on stiff-mud machines.

On the south side of the railroad, and just south of the trolley road from Merchantville to Moorestown is A. Reeve's brick-clay pit (Loc. 149 Pl. XLI, Fig.1), but here the clay dug is at the line of contact between Clay Marl 1, and Clay Marl 2, both being used. The section exposed in 1902 was about thirty feet high and showed the following layers at the top:

Section in A. Reeve's clay pit, Maple Shade.

No. 1 Loamy gravel 2 ft. (Start of Clay Marl 2-) No. 2 Weathered clay, 8 ft. No. 3 Black clay, 6 ft. (Start of Clay Marl 1-) No. 4 Greensand and clay, 6 ft. No. 5 Black clay, 5 ft.

Augustus Reeve Brickyard (Maple Shade Brickworks)-

From the Final 1898 NJ Geological Survey-

AUGUSTUS REEVES (SECOND YARD).

Located where Camden and Burlington railroad crosses the Pensauken Creek, between Maple Shade and Lenola. The clay deposit is here found to be twenty-five to thirty feet deep.

The capacity of the yard is 4,000,000 per year.

Plant consists of one 30-horse-power engine; one 75-horse-power boiler; one pug mill and crusher; one Chambers machine of a capacity of 25,000 per day; two Dutch kilns, having a capacity of 185,000 each.

From eighteen to twenty men are employed and the yard runs six months in the year, but it will now run all the year, as a steam dryer has just been added to the plant.

On the next page is a portrait of Augustus Reeve from the "History of Camden County, New Jersey" by George R Prowell, published in 1886. The book does not mention him having a brickyard in Maple Shade because he didn't yet.



Augustus Reeve expanded the brickyard to include land on the south side of Main St.

South of Main Street-

Augustus Reeve took title on March 17, 1900 deed book 344 page 337 sold by John R. Mason and Margaret W. Mason his wife

from the Iron Bridge on the Camden Turnpike road to land of John R. Mason, Charles C. Haines, late William B. Haines, excepting thereout a lot of land containing one eighth of an acre of land known as the "Roberts Monument Lot" containing Twenty six acres and 81/100 of an acre

North of Main Street-

Augustus Reeve took title on March 10, 1890 under deed book 281 page 616 sold by Frank S. Marlor for \$8,641.24

Beginning stake middle of Moorestown & Camden Turnpike near the Iron Bridge over Pensauken Creek and corner of Thomas Lippincott's land and lands of Caleb Haines, and Josiah H. Venable, etc...

Containing 12 41/100 acres of land be the same more or less. Being the same premises which John Muffett and Mary Ann his wife and Mary Jane Muffett conveyed to the said Frank S. Marlor by deed dated July 31, 1888.

Frank S. Marlor of the city of Philadelphia took title on July 31, 1888 under deed book W 11 page 274 sold by John Muffett and Mary Ann his wife for 1700 dollars John F. Harned Master in Chancery, at Camden is where they appeared.

Found in the 1893-94 Boyd's Burlington County Directory under "Brick Makers"-

Reeve Augustus Maple Shade, Graham S. & Co. Bordentown & Fieldsborough, Graham Sylvester...

Augustus Reeve lived in a mansion in Camden, NJ. and also owned the Pea Shore Brick Works in Pennsauken. His son built a brick mansion on Main Street in Moorestown near the Moorestown- Mount Laurel Road traffic light on the north side.

An excerpt from "The Pennsauken Story" by Jack H. Fichter-

Augustus Reeve was born in 1833 and was the son of William and Mary W. Cooper Reeve. His parents were strict Quakers. In 1862 he married Rebecca, the daughter of Isaac H. and Elizabeth H. Cooper Wood. The newly wed couple were first cousins and direct descendants of Samuel and Elizabeth Coles.

In 1866 Augustus Reeve purchased the Pea Shore Brick Works and it became known as the Pea Shore Brick and Terra-Cotta Works.

John Muffett & Son Brick and Tile Yard-





The John and Robert Muffett Brick and Tile Yard house Now 919 East Main Street, Maple Shade, NJ, converted into a single house. Photo courtesy of Mrs. Senior. Photo taken by Paul D. George in 2000.

The Muffett's house was probably built in 1863 when they took title to the land. It doesn't appear on the 1860 Lake and Beers map. The reason the Muffets are on the 1860 census could be that Nathan Pancoast who owned the Mecray Lane "John Stiles house" was married to Sarah Moffett and perhaps they were related and staying with them. It might be they were living somewhere else. Also, in need of research is if the Moffett family was related to the Reeves family who later owned the brickyard.


John and his son Robert Muffett's brick house on East Main Street is still there today. It was once a double house. The brickyard area can be found on the map of Chester Township in J.D. Scott's 1876 Illustrated Atlas of Burlington County and G.M. Hopkins 1877 Cinnaminson and Part of Chester area maps. The story according to the book "Maple Shade A Story of 300 Years" is that Joseph Walton was a brickmaker and made the brick house for Muffetts the foremen of his brickyard. That is incorrect and what happens when you draw a conclusion from a map alone. It is possible that Thomas Lippincott might have built the house for them.

The Muffett Brickyard was part of the original John Robert's land. (Some might have been Clark's which was very early purchased by the Roberts). Descendant William Roberts had a daughter, Hephzibah Roberts Lippincott, and a son John G. Roberts. The Lippincott couple bought the land from her brother lying on both sides of the Moorestown Camden Turnpike. She and husband Joseph B. Lippincott had several children. One was Joseph W. who farmed the Mason farm- Maple Heights land. One was Thomas who moved to Philadelphia and was a brickmaker. A daughter was Lydia who married Joseph Walton a cabinet maker.

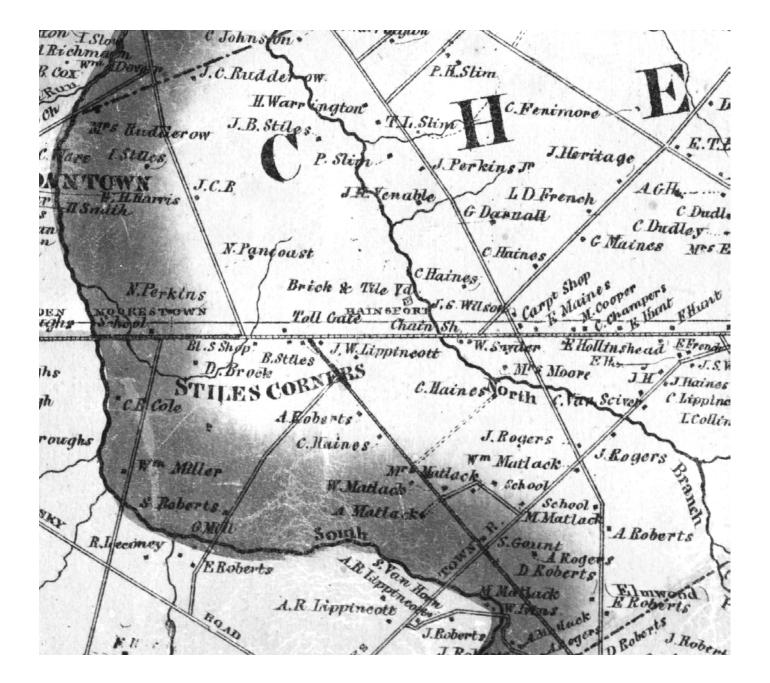
Joseph and heiress Lydia L. Walton sold the land to John and Robert Muffett who already were living in the area, managing the brickyard years prior to buying it for themselves. The 1860 Chester Township census would indicate this as "John and Robert Moffett" are listed. Waltons are not, not even in a later Chester 1873 tax assessor's book of the Chesterford school district No. 27 tax area. There is on a GM Hopkins 1877 map two houses on Walton's land which doesn't include at the time the land of the "Moffett Tile Yard" with its house.

In "Moorestown and Her Neighbors" by James C. Purdy it has a mention of the "John Muffit & Son Brick & Tile Yard." In George DeCou's 1929 book "Moorestown and Her Neighbors" we have this mention-

I regret that I cannot state definitely when the first brickyard was established near Moorestown. The present yards at Maple Shade, owned by the William Graham Brick Manufacturing Company, were conducted by John Moffit and Son in the 1880s. They were undoubtedly established at a much earlier date. Shark's teeth and sea fossils of various kinds are still dug up in the clay pits showing that this section was under water in pre-historic times.



The 1860 census shows Robert Moffett living in the vicinity of Joseph W. Lippincott.



An 1860 Lake and Beers wall map shows a Brick & Tile Yard. (This and the 1860 census with Robert Moffett listed as "Brickmaker" correct any "bad history" that the R.R. brought the brickyards to Maple Shade) Robert Muffett took title on April 1, 1887 under deed book R 11 page 467 sold by John Muffett and Mary Ann his wife for 2000 dollars containing 12 acres of land and 40/100 of an acre. Being the same tract that John Muffett and Robert Muffett became lawfully seized by virtue of a deed bargain and sale on July 25, 1863, sold by Joseph Walton and Lydia L. his wife.

John Muffett took title on July 25, 1863 under deed book J 6 page 276 sold by Joseph Walton of the city and county of Philadelphia, cabinet maker and Lydia L. his wife of the one part, and John Muffett and Robert Muffett of the Township of Chester, county of Burlington, and state of New Jersey, Brick makers of the other part. for the sum of 1551 dollars and 25 cents for 12 acres and 41/100 of an acre.

Lydia L. Walton then Lydia Lippincott

took title on May 20, 1859

under deed book I 6 page 616

sold by Thomas Lippincott and Dinah his wife, and Joseph W. Lippincott and Ann his wife.

Maple Shade's First Known Brickmaker was Thomas Lippincott.

Thomas Lippincott grew up on the original Roberts land and left to live in Philadelphia. He probably learned brickmaking right on the property. Several nearby homes such as the Jeremiah Matlack home and later ones from his time probably got their bricks from along the creek there. His brother, Joseph W., inherited the "Mason Farm" land, and a sister and her husband the brickyard land(s), as he moved. Joseph W. Lippincott was involved in the placing of the Roberts Monument.

Lydia Lippincott took title on December 22, 1858 under deed book I 6 page 616 sold by Thomas Lippincott of the city and county of Philadelphia, Brickmaker, and Dinah his wife, and Joseph W. Lippincott of the township of Chester and county of Burlington and state of New Jersey, Farmer, and Ann his wife, and Lydia Lippincott also of the town of Chester etc...

for the sum of one dollar for the tract of land and plantation, boundary lands of Thomas Lippincott and Benjamin Stiles, containing sixty acres and 2/100 of an acre, Being part of a larger tract of land which William Roberts of Chester died seized having made and published his last will and testament on 7-11-1829 willed described property unto his daughter Hephzibah, wife of Joseph B. Lippincott heirs. Their children were Lydia, Thomas, Edith (died), Ann?, Joseph W. Lippincott.

The brickyards' land was originally part of the "Roberts Family land" owned by Joseph B. Lippincott, and Hephzibah Roberts Lippincott his wife.

Their son Joseph W. Lippincott inherited the farmstead land south of Main Street which was later the Mason farm, then a portion became Maple Heights.

The following Joseph W. Lippincott information is from the book- "American Ancestry: Embracing lineages from the whole of the United States. 1888-1898. Ed. by Frank Munsell, Thomas Patrick Hughes, J. Munsell's sons, 1890" pg. 147-

LIPPINCOTT, JOSEPH WARRINGTON of Philadelphia, Pa., b. at Westfield, N. J., Apr. 11, 1828, educated at Friends' Boarding School, West Town, Pa., farmer, school teacher, surveyor, merchant and real estate manager (m. Nov. 12, 1856, Anna Wills, 6th in desc. from Dr. Daniel Wills, the first practicing physician in West Jersey, came fr. Eng. 1677); had 2 brothers: William Roberts, d. at the age of 21 years, and Thomas, master builder and brickmaker at Philadelphia, Pa.; son of Joseph Burr of Chester, N. J., b. at Westfield July 21, 1784, d. at Moorestown, N. J., Jan. 3, 1854, farmer (m. Apr. 13, 1809, Hephzibah, dau. of William Roberts, A large land-holder, gt.-gr.-son of John Roberts, who came from England 1677).

(Note- that left out his sister Lydia Lippincott.)

From The Friend, Vol. 18, Third month 1845- Married at Friends' meeting-house, Frankford, on Fifth-day, the 6th instant, Thomas Lippincott, of Philadelphia, to Dinah, daughter of William Hilles, of the former place.

Thomas Lippincott shared a patent with James A. Hamer for an Improved Brick Mold. The patent was witnessed by a son, Hilles Lippincott. James Hamer had several patents earlier for brick molds, etc... A Quote from the "Roberts Monument book"-

The fact is, one day about two years ago, while I was in the office of our friend Joseph W. Lippincott on business, he said to me that he had something about which he wished very much to have a talk with me. He said that while he was farming the place which he heired from his father, he filled up what was then quite a deep hole in the ground, so as to be able to farm over the place. He said that that was the very spot where our mutual ancestors, John and Sarah Roberts, had lived in a cave or dugout when they first fixed their settlement on this continent. He said that he was very much afraid that the spot would be forgotten, and that I was a much younger man then he was, he would like for us to go out there some day and he would show me the exact place, then I might tell those yet younger than myself, so that the spot would not be forgotten.

(-Samuel M. Roberts, of Camden, N.J.)

Joseph Walton (Cabinet Maker)-



Joseph Walton

Joseph Walton's photo on the previous page is from the book- "Centennial history of Westtown Boarding School, 1799-1899 By Watson W. Dewees, Sarah Lovett (Brown) Dewees"

From the "Biographical catalogue of the matriculates of Haverford College: together with lists of the members of the college faculty and the managers, officers and recipients of honorary degrees, 1833-1900"-

Walton, Joseph.

b. Phila., Pa., Aug. 3, 1817; d. Moorestown, N. J., Feb. 10, 1898. s. Joseph Walton and Abi Kite. Entered 1833, being No. 17 of the 21 present on the opening day. Teacher; Printer; Surveyor; Dealer in Furniture. Sixteen years Clerk of Philadelphia Yearly Meeting of Friends, 1881-97; Clerk of the Meeting for Sufferings. Editor of *The Friend*, Phila., 1879-98. Compiler or author of the following: "Brief Biographies of Some Members of the Society of Friends;" "Foot-Prints and Way-Marks for the Help of the Christian Traveler;" "Incidents and Reflections, Containing Illustrations of Religious Truth;" "Some of the Doctrines of the Christian Religion as Held by the Society of Friends, extracted from the Writings of William Penn;" "Memoirs of John S. Stokes;" "Incidents Concerning the Society of Friends." m. Dec. 23, 1858, Lydia Lippincott.

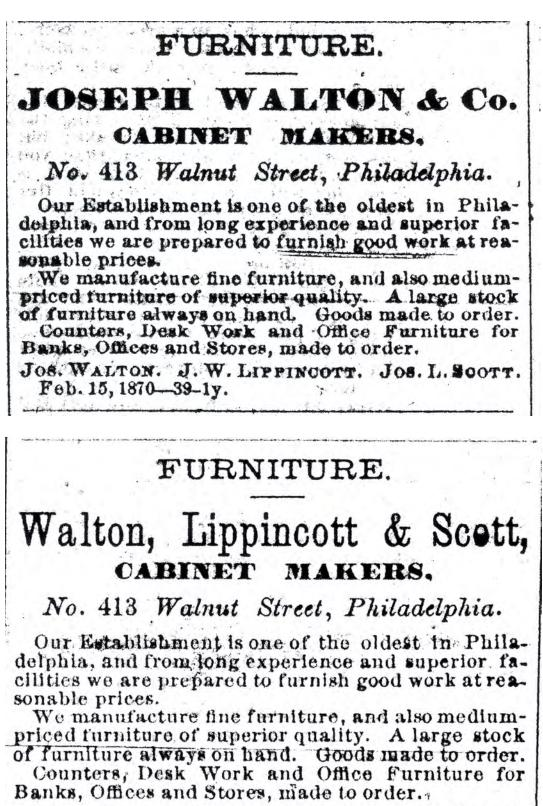
From the "Friends in the Delaware Valley: Philadelphia Yearly Meeting, 1681-1981"-

Joseph Walton (1817-1898) served as clerk of Arch Street Yearly Meeting from 1881 to 1896, a period of sixteen years.1 He had been in the furniture business in his early years, but turned more to Quaker concerns as he grew older...

In the above deeds, Joseph Walton's trade is listed as a cabinet maker. Prior to that he was a school teacher. Later on, he became the editor of "The Friend" for the Arch Street Meeting House in Philadelphia.

Perhaps one would assume that the Lippincott family got Joseph Walton involved into brickmaking. They didn't. It is more probable that he got one of them, Joseph W. Lippincott, into cabinet making! He was interested though in the fossils which were unearthed at the clay pits.

Advertisements found in The New Jersey Mirror newspaper on microfilm-



JOS. WALTON. J. W. LIPPINCOTT. JOS. L. SCOTT. Feb. 15, 1870-39-19.



Joseph Walton was, in his later years, the Editor of the Orthodox Quaker periodical "The Friend" published for the Philadelphia Arch Street Meeting House.

From a Sept 9, 1897 Trenton newspaper-

Joseph Walton, the venerable editor of The Friend; the oldest publication extant in the interest of the Society of Friends, was stricken with paralysis at his home in Moorestown, N.J., last week. Friend Walton is well in the eighties, and has been a remarkably well preserved and active man for one of his age. For many years he was clerk of Arch Street Yearly Meeting, serving until last spring, when he was released from further service at his own request.

MOORESTOWN FRIENDS CEMETERY MAIN STREET MOORESTOWN, NJ

WALTON

419. Joseph Walton Born 8th Mo. 4th 1817 Died 2nd Mo. 10th 1898
420. Lydia L. Walton Born 12th Mo. 17th 1811 Died 1st Mo. 24th 1901
421. Mary A. Walton Died 2nd Mo. 10 1879 Aged 82 Years & 5 Mo's
422. William Walton Born 12 Mo. 18, 1797 Died 9 Mo. 27, 1883

Besides teaching and furniture making, Joseph Walton enjoyed sciences such as fossil gathering and botany. Joseph W. Lippincott enjoyed ornithology.

Joseph Walton and brother-in-law Joseph W. Lippincott were both teachers at Westtown boarding school.

Their relative Thomas Lippincott was the first known brickmaker of Maple Shade.

This is a PDF version of my brickyard page at mapleshadehistory.com

For more information about the Maple Shade, NJ brickyards see Dennis Weaver's book "Maple Shade, We Celebrate 100 Years."

© Dennis Lee Weaver